Center for Embedded Networked Sensing

Navigation and Applications actería to Sensing in Marine Environments

Introduction: Locating and Tracking Gradient Sources

Problem Characteristics

- Assumption: The source generates a gradient which can be sensed by • the robots
- Dynamic source: The intensity of the gradient generated by a source may vary over time
- Source Location: The gradient source location may vary over time
- Multiple Gradient Sources: There can be multiple gradient sources near the robots
- Applications: Temperature, Light intensity, Chlorophyll, pH, Opacity, Salinity (conductivity), Minerals etc.

Produced through the action of flagella

Move towards nutrient sources by following gradients

Characteristics of Bacterial Motion

- Move towards attractive stimuli and away from harmful substances in a process known as Chemotaxis
 - A straight run of an average duration followed by an uncoordinated tumble which randomizes the direction of the next run

Phototaxis Experiments with Robomote

Problem Description: Locate and Track Dynamic Gradient Sources

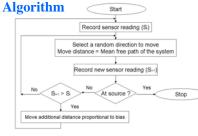
Solution Criteria

- Simplicity
- · Robust and adaptive to changes in environment · Minimality in
- sensing/memory/communication/processing
- · Insensitive to errors in sensing
- · Should not require localization
- Should work in-situ
- · Should have a small form factor and be scalable


Proposed Solution: Biased Random Walk








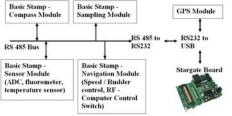
Source Localization



Biased Random Walk Directed Motion



Mobile Platform - Architecture



Application Areas

· Ocean coast monitoring, generating gradient profiles, Distributed plume source tracking, Detecting oil spill boundaries

Preliminary field tests

- Shelter Is., NY
- **USC Campus**
- Balboa Lake, San Fernando Valley _
- James Reserve, Idyllwild, CA
- Successful autonomous navigation to GPS waypoints
- Change in control architecture from RS-232 to single bus RS-485, making the system plug-n-play
- Addition of PID controller to navigation module

Conclusions

- · Success with single source localization
- · Success with localizing multiple dynamic sources
- · Adapt to boundary detection
- Modest tolerance to errors in sensor measurements (only the difference in readings is used to make a decision, not the absolute sensor readings)
- · Requires minimal amount of memory/sensor

Limitations

· The system takes time to converge to the gradient source. This makes it unsuitable for applications where the source moves rapidly



